Yerba Buena Island Multi-use Pathway Project



San Francisco County Transportation Authority

Agenda Item 12 February 22, 2023

Yerba Buena Island Multiuse Path Project

Extend multiuse path from Bay Bridge YBI Bike Landing to Macalla Road

Enable bicyclists and pedestrians coming from East Bay to travel to Treasure Island ferry terminal to board ferries to downtown San Francisco

Part of Bay Skyway Project



Preliminary Project Schedule



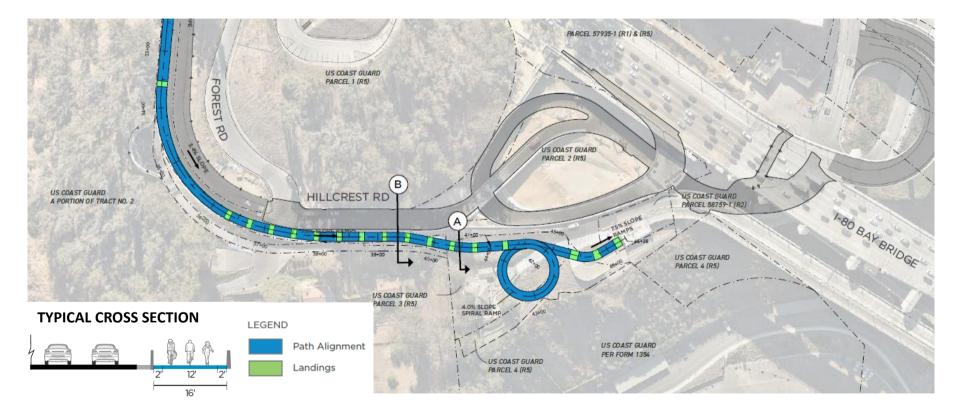


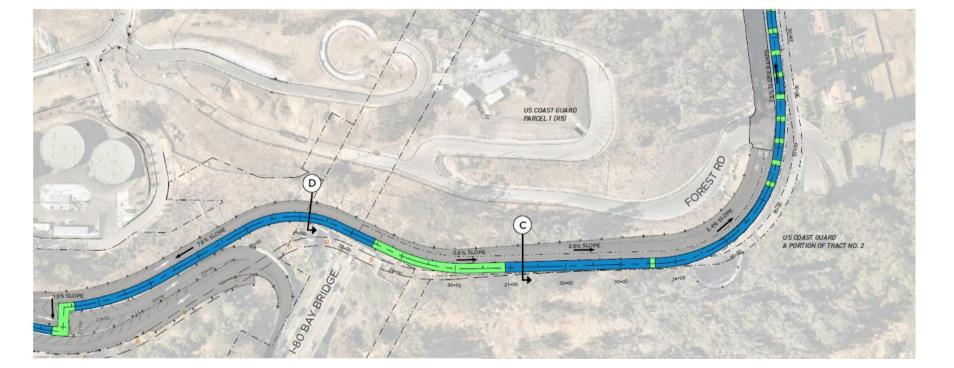
Preliminary Project Delivery



- Project may be delivered in 4 segments to take advantage of construction of other YBI Projects and to reduce construction impact and cost
- Segment 1 is next to YBI Bike Landing/Southgate Road and may be constructed as a standalone project
- Segment 2 will be constructed as part of Hillcrest Road Project which will widen road to meet City standards
- Segment 3 is part of West Side Bridges Project and will restripe shoulder to include multi-use path
- Segment 4 will install a multi-use path to Macalla Road intersection and may be constructed as a standalone project











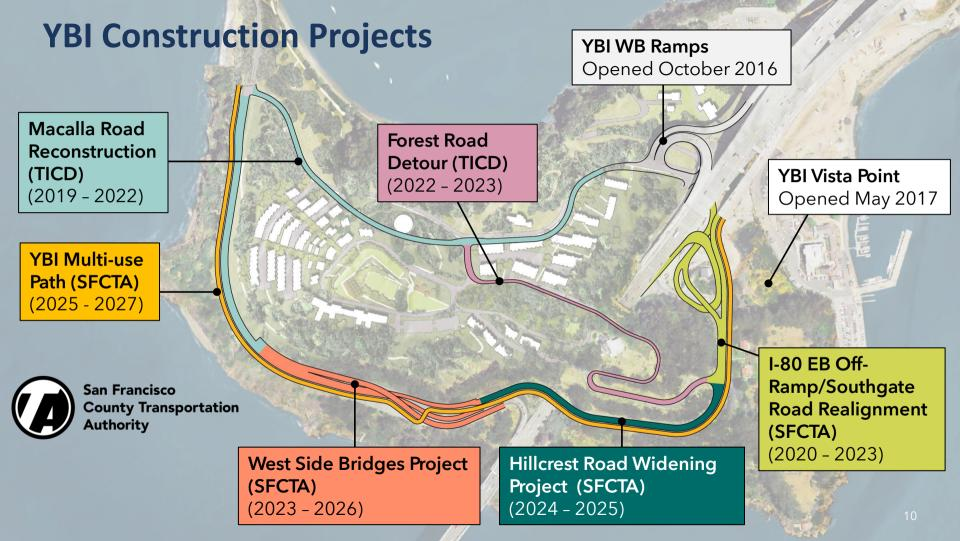




YBI Multiuse Path – Funding Plan



Funding Source	Amount (\$M)	Status
Federal - One Bay Area Grant (OBAG)	\$3.00	Planned (wait list)
Federal - OBAG Fund Exchange	\$4.10	Committed
Federal - RAISE	\$4.10	Planned
State - Local Partnership Program (LPP) Formulaic	\$1.00	Committed
State - Active Transportation Program	\$3.80	Committed
State - LPP Competitive	\$14.00	Planned
State - Solutions for Congested Corridors	\$42.00	Planned
BATA Rehab	\$5.80	Committed
Local - MTC Priority Conservation Area	\$1.00	Committed
TOTAL	\$78.80	



Thank you.

sfcta.org

Project contact: mike.tan@sfcta.org

