















#### CAR FREE COMPLIANCE: 2021 OUTREACH



#### March – End of Year

- SFPD & PCOs
- Signage audit w/PD
- New VMS signs
- Traffic reporters
- Ride hailing & delivery
- New social media
- Regional transit agencies
- Ad buys digital, radio, print
- Bus tails
- Map updates






Going for a drive? Keep if off Market St. #SFMTA & #SFPD step up enforcement on #carfreemarketstreet



Creating a Better Market Street: Carfree Enforcement to Resume sfmta.com

1:30 PM · 4/20/21 · Salesforce - Social Studio





#### CAR FREE MARKET COMPLIANCE CAMPAIGN



#### Renewed Compliance Campaign launched March 29, 2021

- SFPD Traffic Company and SFMTA PCOs visible 5-6 days/week
- More than 1323 stops by SFPD in March and April
- Positive feedback on police presence supports the Mayor's Mid Market Safety and Vibrancy Initiative
- Unauthorized drivers largely tourists from the Bay Area or in rental cars



VIOLATION	Warnings	Citations
Fail to obey sign or signal	400	89
Drive in Transit Lane	336	56
Disobey traffic control device	124	40
Red Light Violation	42	3
Riding Scooter on sidewalk	31	1
Other	128	32
Overall Totals	1092	239

SFPD contacts on Market St and adjacent cross streets 3/29-5/22/21

#### **RECENT & UPCOMING IMPROVEMENTS**



- May Two-way conversion of Jones Street
- **July** Muni-Only lane from 3<sup>rd</sup> to Main Street, speed limit to 20 MPH
- August Transit/Taxi/Bus interaction study
- **September** Required Right Turn westbound at Hayes Street
- **Fall** Two-way Spear Street
- TBD Required right turn westbound at Geary Boulevard





# BETTER MARKET STREET QUARTERLY UPDATE

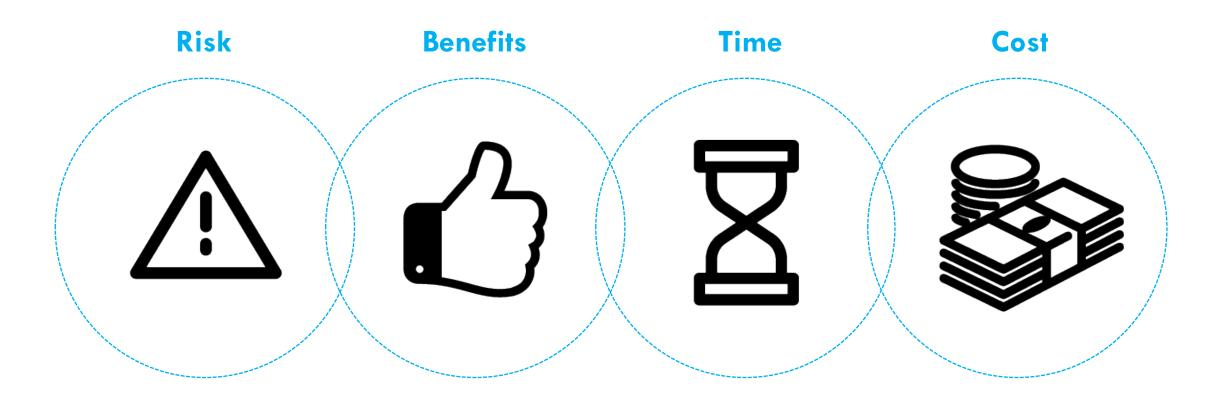
#### 2020: SCOPE OF WORK 5<sup>TH</sup> TO 8<sup>TH</sup> STREETS



Reline 3'x5' sewer	Traffic signal upgrade	Repaving
Replace sewer laterals	New overhead wires	Curb ramps
Reline 16" water	Traction power upgrade	Landscaping
Replace 8" water distribution line	New center boarding islands	Limited sidewalk replacement
AWSS	Track replacement	Street furniture
	BART grate replacement	

#### CONSIDERATIONS





#### 2021: CONSTRUCTION ALTERNATIVES



#### **ALTERNATIVE 1:**

"SAS"

Safety, Accessibility & Streetscape

#### **ALTERNATIVE 2:**

"COMBO"

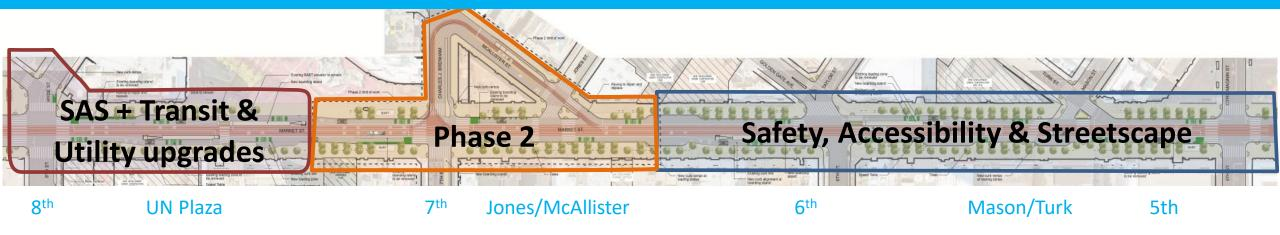
Safety, Accessibility & Streetscape + Transit & Utility Upgrades

#### Safety, Accessibility & Streetscape



- Provide a full **traffic signal upgrade** to assist people who bike, walk, drive and take transit
- **Repave** the curb lane and full intersections, including the crosswalks, to provide a smoother ride for cyclists and safer crossing for pedestrians
- Construct ADA-compliant curb ramps to increase accessibility
- Construct **bulb outs** at Sixth and Hyde streets, and at Market/Mason/Turk to shorten crossing distances
- Replace sidewalk at the corners to reduce tripping hazards
- Streetscape improvements including new trees, benches and bike racks

#### Safety, Accessibility & Streetscape + Transit & Utility Upgrades



- Safety, Accessibility & Streetscape benefits PLUS
- Full scope of work from 8th Street through UN Plaza, including:
  - **Transit Improvements** Improve transit performance and reliability; longer, wider fully accessible boarding islands; stop optimization
  - **Bicycle Improvements & Traffic Calming** Prioritize curb lane in this area for people biking, taxis, and commercial vehicles; shift all transit to center lane for one block; install speed tables in curb lane
  - Upgraded utilities Sewer, water, AWSS, track, Overhead Contact System wires, and traction power

#### PROJECT TRADEOFFS



## SAS includes critical surface improvements

but

would remove transit improvements and state of good repair.

SAS project is lower risk, fewer benefits.



- Does not include full project scope
- Will require a return to the street to repair existing utilities

Combination includes SAS
plus full scope of work
for 800 feet
but

is higher risk and has more construction impacts

Combination project is higher risk, but has more benefits



- Unforeseen conditions with underground utilities
- Staying on schedule
- Greater impact to businesses and the F-Line streetcars

### CURRENT CONSTRUCTION FUNDING



Federal BUILD Grant	\$15M
Federal OBAG	\$3.4M
State Affordable Housing & Sustainable Communities Grant	\$2.7M
Local Prop. K Sales Tax	\$11.6M
Local Certificates of Participation	\$3M
Local SFMTA GO Bond	\$42M
SFPUC	\$22.1M
BART	\$3M
	\$102.8M