# Yerba Buena Island Multiuse Pathway Project

ATP & PCA Grant Recommendations



San Francisco County Transportation Authority

Item #9

April 28, 2021

## YBI Multi-use Pathway Vision



San Francisco County Transportation Authority

Create YBI pedestrian and bicycle network connections

- Future Ferry Terminal
- Proposed Bay Bridge
  West Span Pathway (Bay Skyway)
- Vista Point Landing
- YBI Historic District/Pier E2



#### **YBI Multi-use Pathway Vision**



San Francisco County Transportation Authority

Map shows path from Vista Point to the Ferry Terminal, the portion that relates to the subject grants:

ATP - Active Transportation Program

PCA - Priority Conservation Area



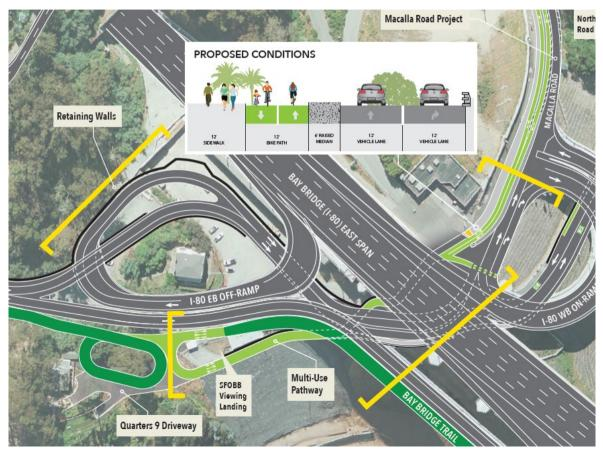
## Protected Multi-use Path - Southgate Rd

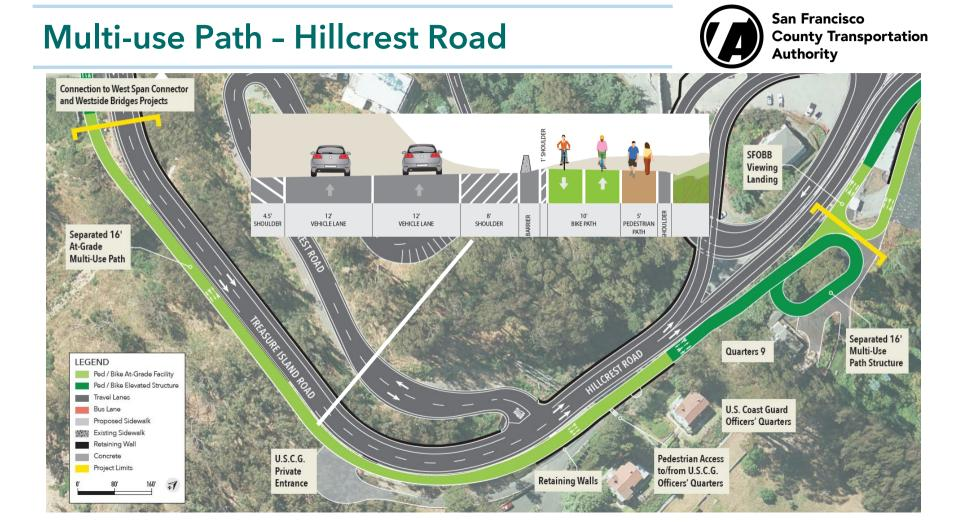
San Fr. Count Author

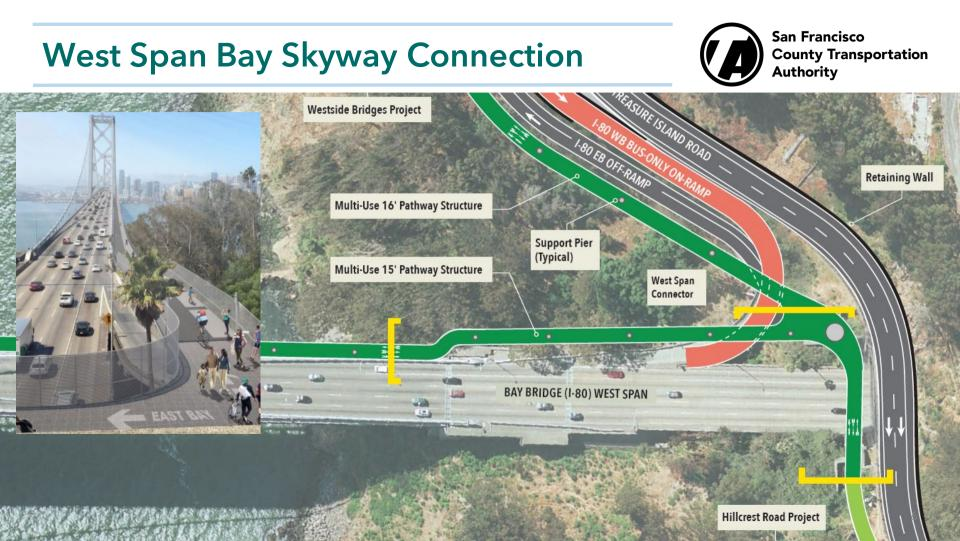
San Francisco County Transportation Authority

Two-way Class 1 bike/ped path connecting to SFOBB Viewing Landing/Quarters 9 Vista Point

ADA compliant -5% grade max



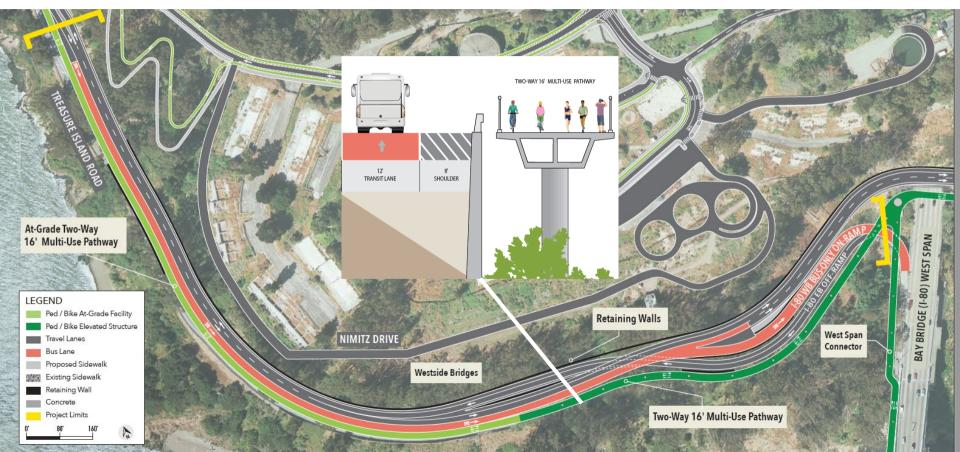


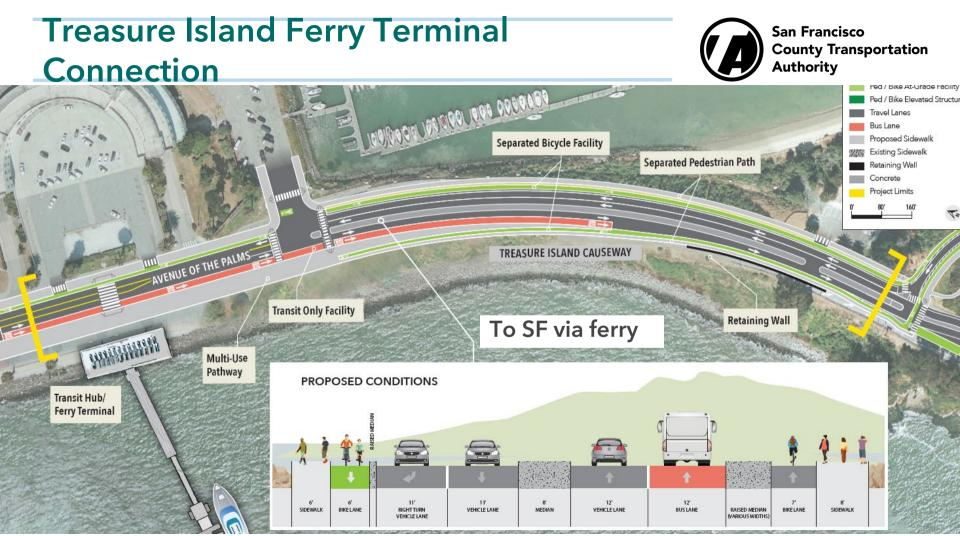


#### Multi-use Path - West Side Bridges



San Francisco County Transportation Authority







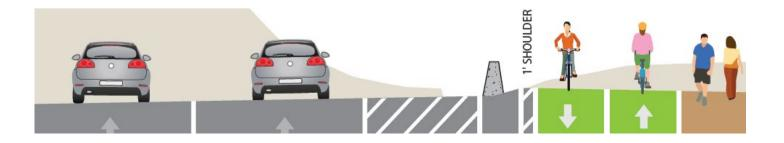
San Francisco County Transportation Authority

PCA \$1 million recommendation for Preliminary Engineering/Environmental Document

ATP \$3.8 million recommendation for design

Board Resolution of Local Support required by 7/1/2021

Authorization to execute Caltrans funding agreements



### **Funding Plan**



San Francisco County Transportation Authority

Project Phase and Fund	Amount
PE/ED - Local Partnership Program	\$1,000,000
PE/ED - Priority Conservation Area	\$1,000,000
PE/ED - Infill Infrastructure Grant	\$1,000,000
PE/ED Subtotal	\$3,000,000
Design - Active Transportation Program	\$3,800,000
Design - Regional Measure 3 (Planned)	\$3,800,000
Design - Infill Infrastructure Grant	\$3,800,000
Design Subtotal	\$11,400,000
PE/ED/Design Total	\$14,400,000
Estimated Construction	\$75,000,000

# Thank you. Any Questions?

sfcta.org



San Francisco County Transportation Authority