

13TH STREET /

Alternative **One-Way Otis Street**

NOTES

Market Street Hub Project Improvements

SoMa Freeway Ramp Intersection Safety Study Proposals

- Bulb-outs and curb ramps
- 13th Street

- off-ramp to Mission Street
- New crosswalk striping



San Francisco **County Transportation**

MISSION STREET / US 101 NB OFF-RAMP

• Protected cycle track on 13th and Duboce Avenue, channelize westbound bicycle lane and realign US 101 ramp to increase bicyclist visibility and reduce conflicts

• Remove U-turn from Otis St. to Mission St. to reduce number of traffic movements and conflicts

• Median refuge islands for people crossing Duboce and

• Pedestrian and traffic signal upgrades

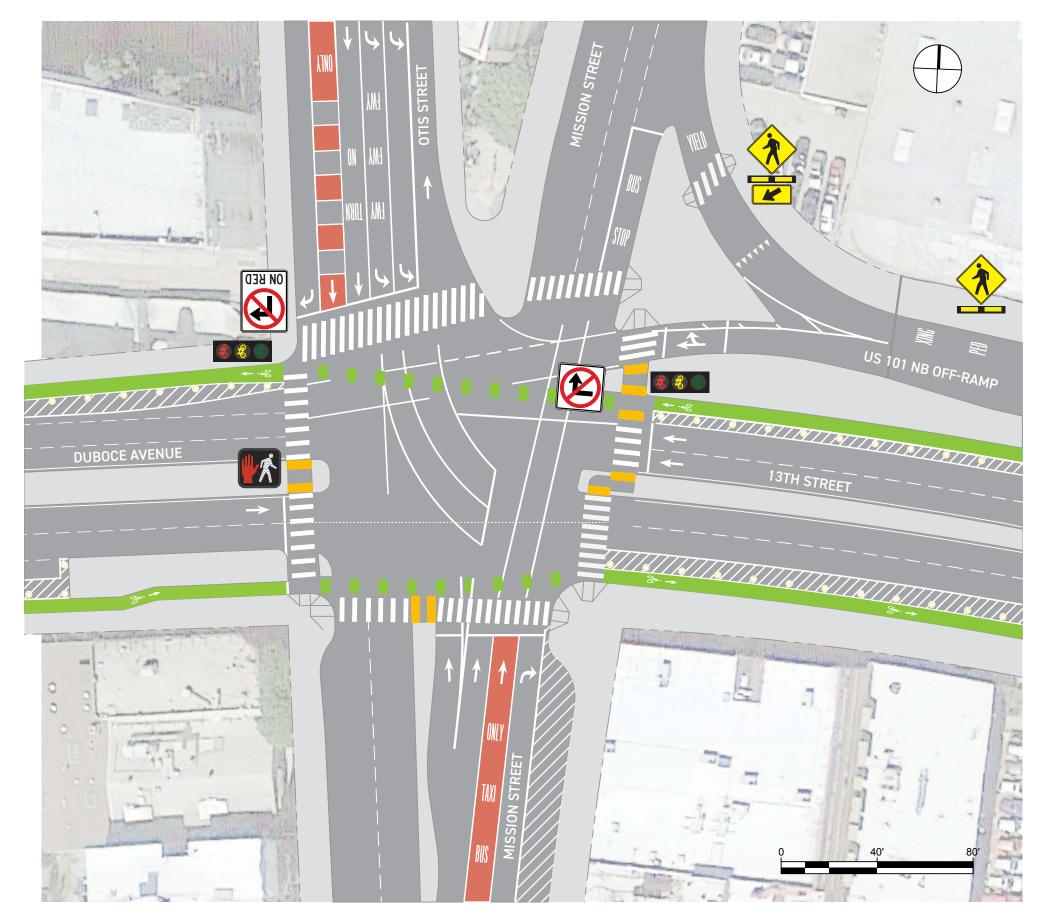
• Brighter lighting under the bridge

• Accessible Pedestrian Signal (APS) for all crosswalks

• Crosswalk flashing beacons and signage on un-signalized

• Bus-only lanes on Mission St. approaching the intersection

• Additional signal heads and signs for improved visibility



13TH STREET /

Alternative **Two-Way Otis Street**

NOTES

Market Street Hub Project Improvements

- traffic to Otis St.

SoMa Freeway Ramp Intersection Safety Study Proposals

- Bulb-outs and curb ramps
- 13th Street

- off-ramp to Mission Street
- New crosswalk striping



San Francisco **County Transportation** Authority

MISSION STREET / US 101 NB OFF-RAMP

• Protected cycle track on 13th and Duboce Avenue

• Two-way Otis Street. Modify Mission St. median and remove U-turn from Otis St. to Mission St. to accommodate

• Median refuge islands for people crossing Duboce and

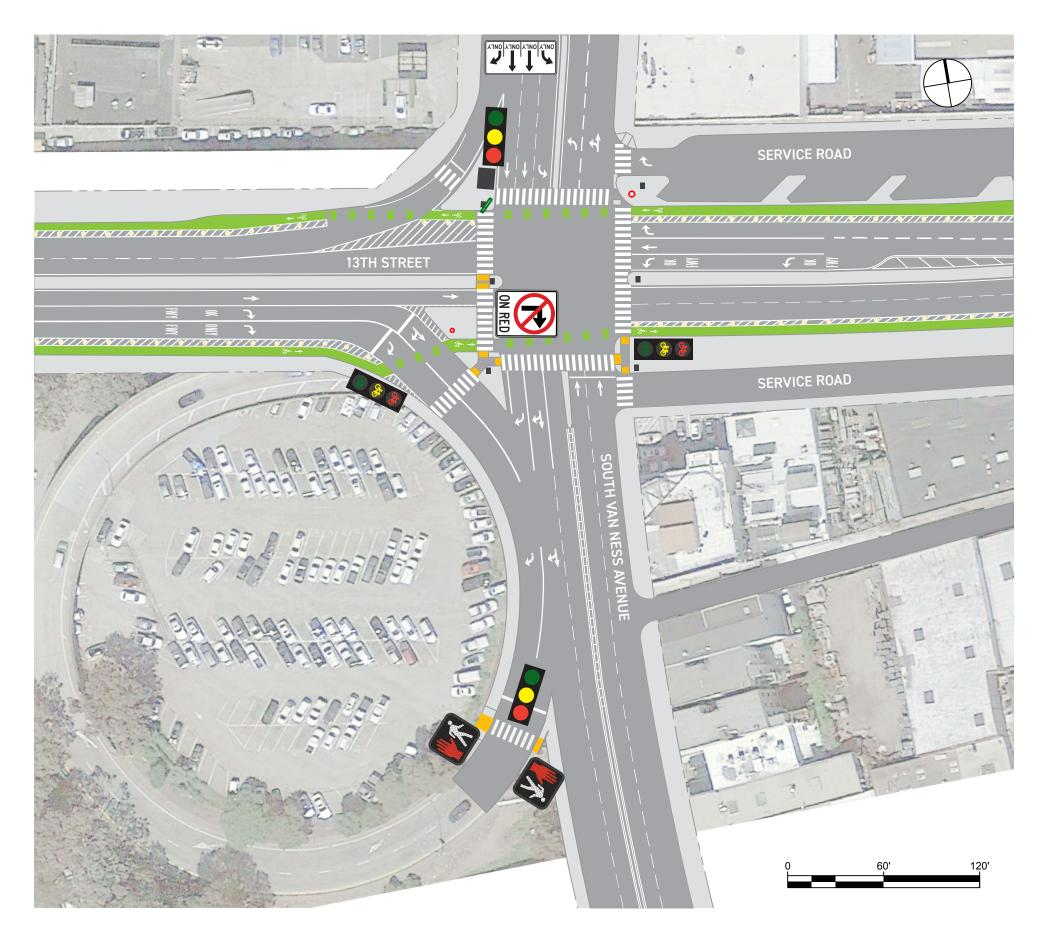
• Pedestrian and traffic signal upgrades

• Brighter lighting under the bridge

• Accessible Pedestrian Signal (APS) for all crosswalks

• Crosswalk flashing beacons and signage on un-signalized

• Bus-only lanes on Mission St. approaching the intersection



13TH ST /

NOTES

- Protected cycle track on 13th Street

SoMa Freeway Ramp Intersection Safety Study Proposals

- Bulb-outs and curb ramps

- Brighter lighting under the bridge
- Protected left-turn from S Van Ness Ave. to 13th Street
- New traffic signal and pedestrian crosswalk at the US 101 freeway southbound on-ramp



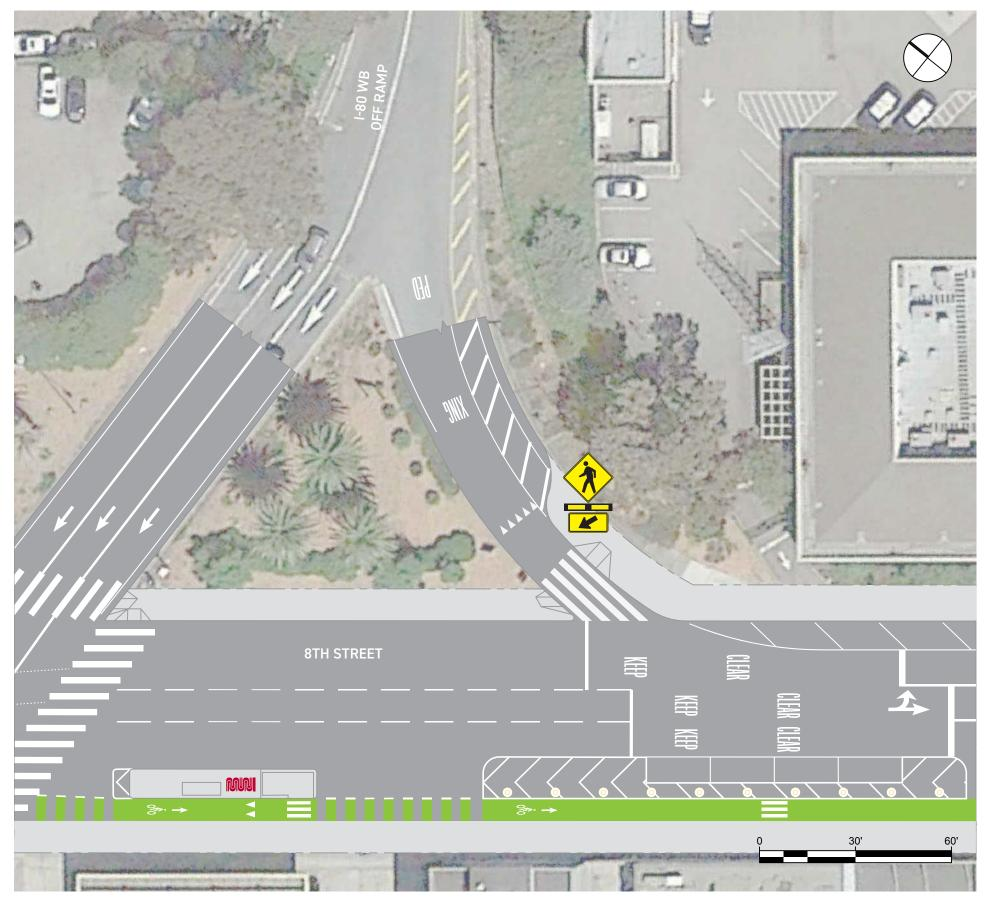
San Francisco County Transportation Authority

SOUTH VAN NESS AVE /

US 101 SB ON-RAMP

Market Street Hub Project Improvements

- Median refuge islands across 13th Street
- Pedestrian and traffic signal upgrades
- New sidewalk on west side of S Van Ness Ave.



8TH STREET (MIDBLOCK) / I-80 WB OFF-RAMP

NOTES

- Transit boarding island
- Protected bike lane

SoMa Freeway Ramp Intersection Safety Study Proposals

- Bulb-outs and curb ramps
- Crosswalk flashing beacons and signage
- Additional streetlighting



San Francisco County Transportation Authority

SFMTA 8th Street Safety Project Improvements

• Crosswalk striping and yield line upgrades





San Francisco **County Transportation** Authority

BRYANT STREET / 8TH STREET / I-80 EB ON-RAMP

(Capital Project)

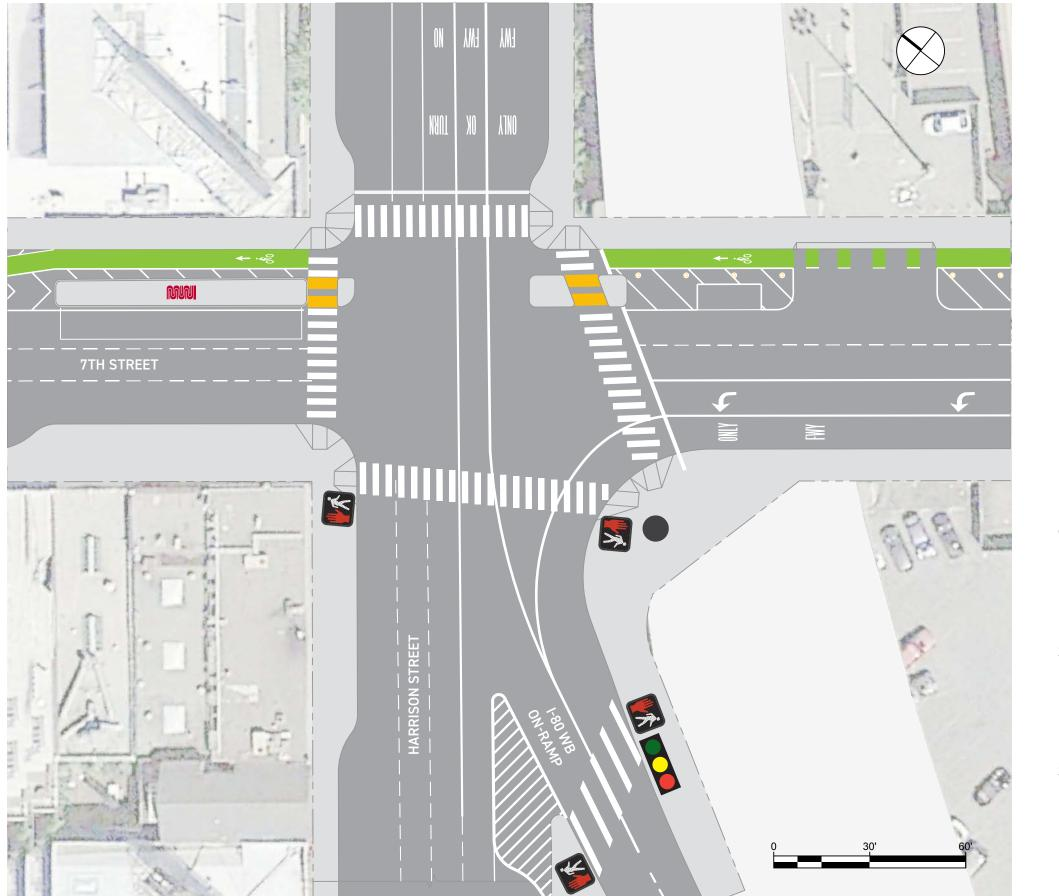
NOTES

SFMTA 8th Street Safety Project Phase 2 Project Improvements

- Protected bike lane on 8th Street
- Transit boarding island

SoMa Freeway Ramp Intersection Safety Study Proposals

- New crosswalk across Bryant Street with protected signal phase and Leading Pedestrian Interval (LPI)
- New sidewalk along north side of Bryant St., new crosswalk across on-ramp with new traffic signal
- Bulb-outs and curb ramps
- Median refuge island modification
- Crosswalk striping upgrades
- Overhead lane assignment signs
- New traffic signal upgrades to improve visibility



San Francisco **County Transportation** Authority

NOTES

Caltrans I-80 On-Ramp Project Improvements

- Upgraded traffic signals

SFMTA 7th Street Bikeway Project Improvements

- Transit boarding island

SoMa Freeway Ramp Intersection Safety Study Proposals

- Median refuge islands across 7th Street
- Bulb-outs and curb ramps
- Bus bulb at south side of Harrison St. east of the intersection

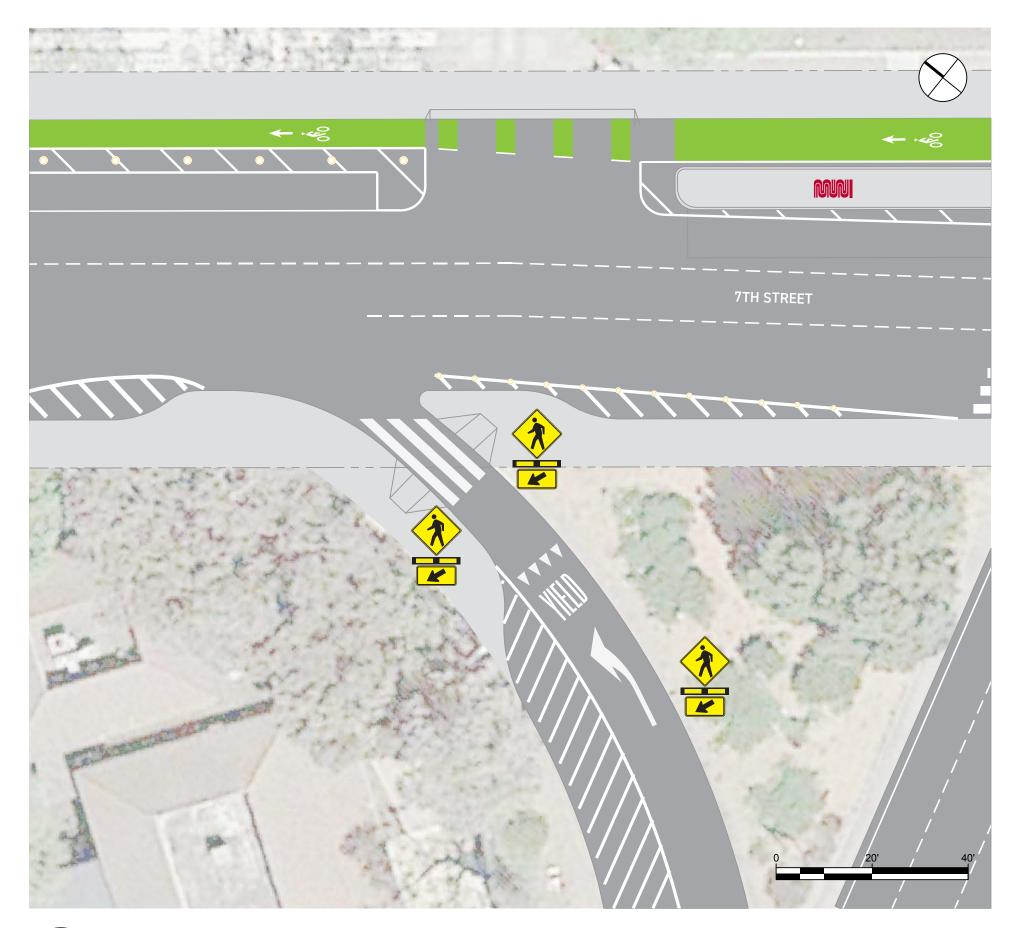
HARRISON STREET / 7TH STREET / I-80 WB ON-RAMP

(Capital Project)

• New pedestrian signal at crosswalk across the I-80 on-ramp

• Protected bike lane on 7th Street

• New signalized pedestrian crosswalk across Harrison Street



7TH STREET (MIDBLOCK) / I-80 EB OFF-RAMP

NOTES

- Protected bike lane on 7th Street
- Transit boarding island

SoMa Freeway Ramp Intersection Safety Study Proposals

- Bulb-outs and curb ramps
- Crosswalk flashing beacons and signage
- Crosswalk striping and yield line upgrades
- Recommended improvement will require Caltrans approval and Muni re-route options.



San Francisco County Transportation Authority

SFMTA 7th Street Bike Lane Project Improvements

• Lane reduction from two to one at the I-80 off-ramp approach



NOTES

• Protected bike lane on 7th Street

SoMa Freeway Ramp Intersection Safety Study Proposals

- (requires Caltrans approval)
- Bulb-outs and curb ramps
- Crosswalk striping upgrades
- Bus bulb
- Additional traffic signal upgrades
- Additional pedestrian level lighting

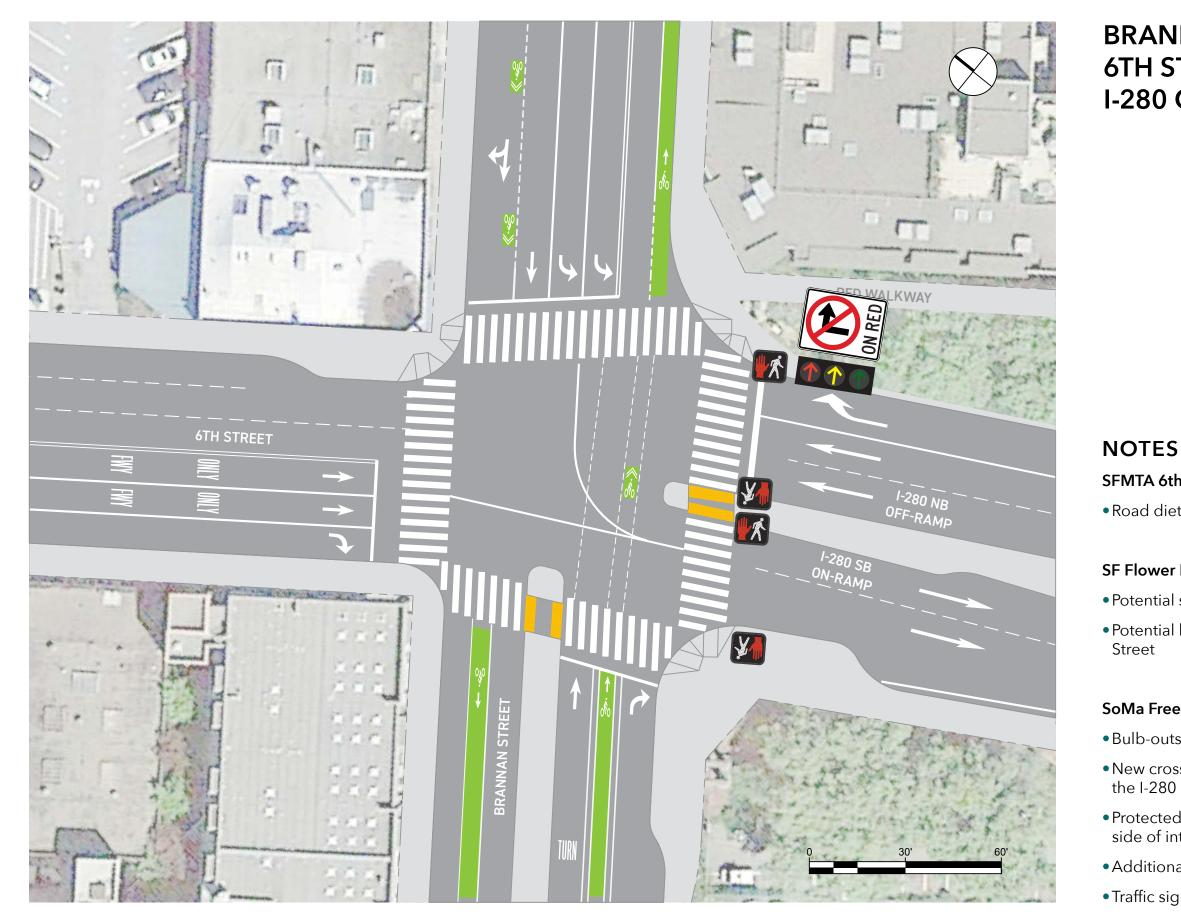


San Francisco County Transportation Authority

BRYANT STREET / 7TH STREET / I-80 EB OFF-RAMP

SFMTA 7th Street Bike Lane Project Improvements

• Lane reduction from three to two on the I-80 offramp approach





San Francisco **County Transportation** Authority

BRANNAN STREET / 6TH STREET / I-280 ON/OFF-RAMP

SFMTA 6th and Brannan Road Diet Project Improvements

• Road diet and bike lanes on Brannan Street

SF Flower Mart Improvements

Street

• Potential sidewalk widening on 6th Street

• Potential bike lane or cycle track on westbound Brannan

SoMa Freeway Ramp Intersection Safety Proposals

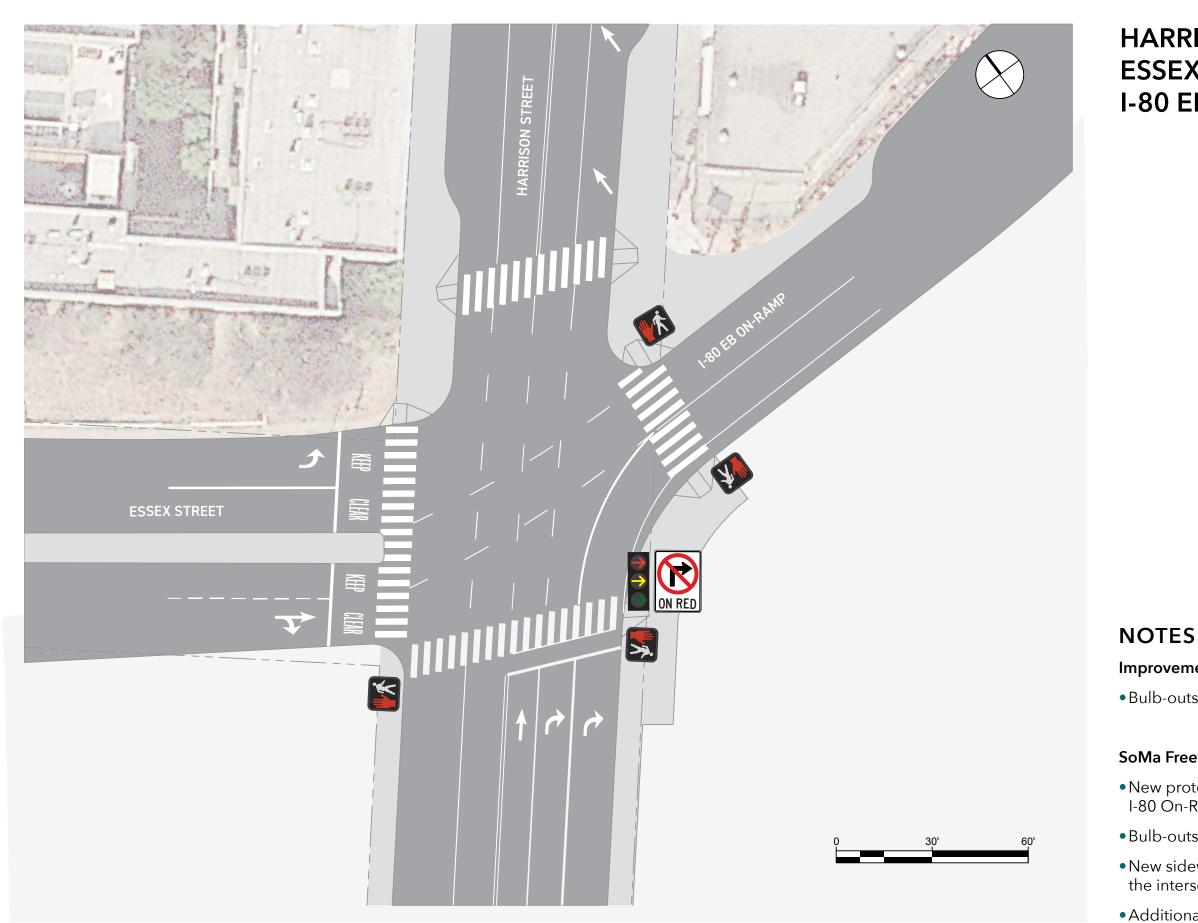
• Bulb-outs, curb ramps and median refuge islands

• New crosswalk and median refuge island across the I-280 approach

• Protected signal phase for Brannan crosswalk on east side of intersection

•Additional high-visibility crosswalks

• Traffic signal upgrades





San Francisco **County Transportation** Authority

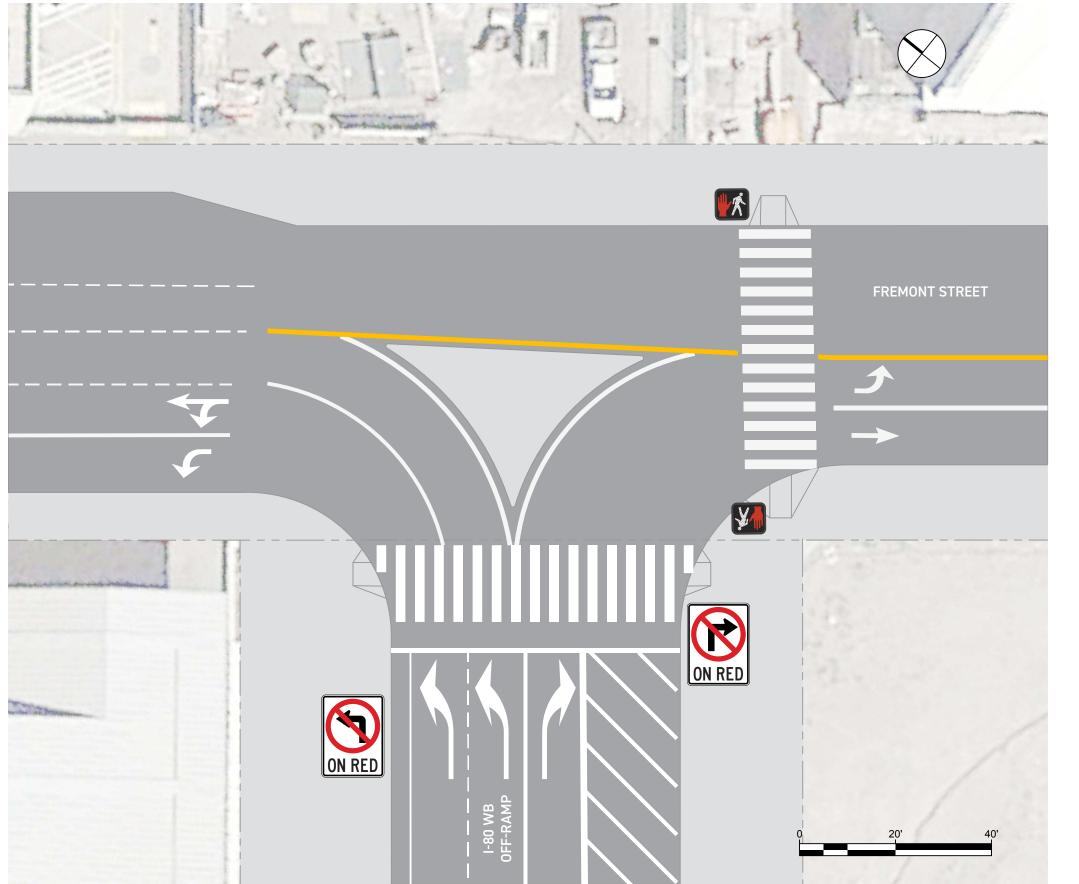
HARRISON STREET / ESSEX STREET / I-80 EB ON-RAMP

Improvements by Others

• Bulb-outs on Harrison Street by adjacent developments

SoMa Freeway Ramp Intersection Safety Study Proposals

- New protected crosswalks across Harrison Street and I-80 Ón-Ramp
- Bulb-outs and curb ramps
- New sidewalk on south side of Harrison St. west of the intersection
- Additional traffic signal upgrades





San Francisco County Transportation Authority

NOTES

FREMONT STREET / I-80 WB OFF-RAMP

SoMa Freeway Ramp Intersection Safety Study Proposals

• New crosswalk and pedestrian signals across Fremont Street

• Crosswalk striping and curb ramp upgrades

• Raised traffic splitter island